














LARRY R. GALE ACCESS

CAMDEN COUNTY
195 ACRES

LEGEND

- Boundary 
- Paved Road 
- Gravel Road 
- Hiking Trail 
- Parking Lot 
- Privy 
- Pond 
- Covered Fishing Dock 
- Courtesy Dock 
- Boat Ramp 
- Forest 
- Topography 
- Disabled Accessible 



VICINITY MAP

